RESEARCH ARTICLE

Open Access

Assessing the extent of land-use change around important bat-inhabited caves



Mariëtte Pretorius^{1,2}, Wanda Markotter¹ and Mark Keith^{2*}

Abstract

Background: Modification and destruction of natural habitats are bringing previously unencountered animal populations into contact with humans, with bats considered important zoonotic transmission vectors. Caves and cave-dwelling bats are under-represented in conservation plans. In South Africa, at least two cavernicolous species are of interest as potential zoonotic hosts: the Natal long-fingered bat *Miniopterus natalensis* and the Egyptian fruit bat *Rousettus aegyptiacus*. Little information is available about the anthropogenic pressures these species face around important roost sites. Both bats are numerous and widespread throughout the country; land-use changes and urban expansions are a rising concern for both conservation and increased bat-human contact.

Results: Our study addressed this shortfall by determining the extent of land-cover change around 47 roosts between 2014 and 2018 using existing land cover datasets. We determined the land-cover composition around important roost sites (including maternity, hibernacula and co-roosts), distances to urban settlements and assessed the current protection levels of roost localities. We detected an overall 4% decrease in natural woody vegetation (trees) within 5 km buffer zones of all roost sites, with a 10% decrease detected at co-roost sites alone. Agricultural land cover increased the most near roost sites, followed by plantations and urban land-cover. Overall, roosts were located 4.15 ± 0.91 km from urban settlements in 2018, the distances decreasing as urban areas expand. According to the South African National Biodiversity Institute Ecosystem Threat Status assessment, 72% of roosts fall outside of well-protected ecosystems.

Conclusions: The current lack of regulatory protection of cavernicolous bats and their roosts, increasing anthropogenic expansions and proximity to human settlements raises concerns about increased human-bat contact. Furthermore, uncontrolled roost visitation and vandalism are increasing, contributing to bat health risks and population declines, though the extent of roosts affected is yet to be quantified. In an era where pandemics are predicted to become more frequent and severe due to land-use change, our research is an urgent call for the formal protection of bat-inhabited caves to safeguard both bats and humans.

Keywords: Caves, Conservation, Tree-loss, Urbanization, Miniopterus, Rousettus, South Africa

*Correspondence: mark.keith@up.ac.za

² Mammal Research Institute, Department of Zoology and Entomology, Faculty of Natural and Agricultural Sciences, University of Pretoria, Pretoria, South Africa

Full list of author information is available at the end of the article



Background

Globally, caves and other underground openings are vital to the survival of numerous bat (Order Chiroptera) species [9, 21, 52]. Cavernicolous bats are generally colonial and their populations are concentrated in a limited number of large colonies [17, 70]. These bats are typically central-place foragers which concentrate their feeding activities within a relatively small area around the roost site [70]. However, some species may range

© The Author(s) 2021. **Open Access** This article is licensed under a Creative Commons Attribution 4.0 International License, which permits use, sharing, adaptation, distribution and reproduction in any medium or format, as long as you give appropriate credit to the original author(s) and the source, provide a link to the Creative Commons licence, and indicate if changes were made. The images or other third party material in this article are included in the article's Creative Commons licence, unless indicated otherwise in a credit line to the material. If material is not included in the article's Creative Commons licence and your intended use is not permitted by statutory regulation or exceeds the permitted use, you will need to obtain permission directly from the copyright holder. To view a copy of this licence, visit http://creativecommons.org/ficenses/by/4.0/. The Creative Commons Public Domain Dedication waiver (http://creativecommons.org/publicdomain/zero/1.0/) applies to the data made available in this article, unless otherwise stated in a credit line to the data.

widely to forage and to reach other roost sites [22] and are therefore sensitive to broader landscape alterations [40]. Threats impacting caves, as well as the foraging area around the roost, make an entire population vulnerable to habitat destruction across a broader scale [69]. Despite this, various caves worldwide are not afforded protection and face threats such as vandalism, pollution, illegal mining and land-cover change [54, 81]. Research has suggested that various bat species, especially those with specific habitat and roosting requirements [39, 74], like cavernicolous bats, are negatively affected by anthropogenically-induced landscape changes [4, 15, 35, 42, 43]. Most bat species are particularly sensitive to the loss of natural woody vegetation [6], land-cover types which are vulnerable to land-use change and fragmentation [43, 47].

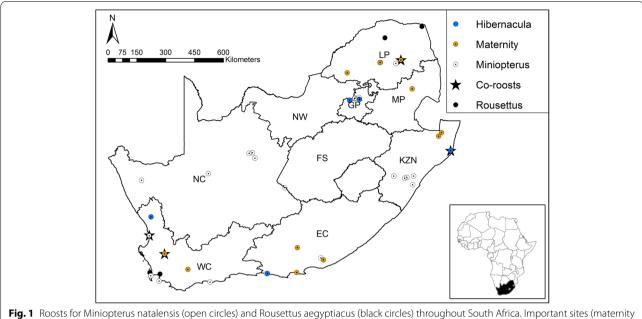
South Africa has one of the fastest urbanisation rates worldwide and the demand for resources is increasing [75], leading to negative impacts on the natural landscape and bringing humans and livestock into closer contact with wildlife. The key activities driving habitat loss are land clearing for agriculture, expanding human settlements, intensifying plantation forestry and mining and infrastructure development, jointly resulting in a 21% loss of South Africa's natural terrestrial ecosystems [80]. Habitat loss is concerning at both a local and a global scale, given that the ongoing modification and destruction of natural habitat and the intensification of anthropogenic land use is bringing previously wild animal populations into closer contact with humans than ever before [37]. Notably, changes in land cover are strongly linked to the increasing emergence of zoonoses worldwide [2], with bats acknowledged as one of the prevalent host species for a variety of viruses [32, 44, 51]. To prevent zoonotic spillover, a variety of ecological interventions (e.g., reducing contact rates between humans and wildlife) can be applied to break the chain of transmission [66]. These ecological approaches necessitate a better understanding of various behavioural, physiological and ecological aspects of the host population for interventions to be successful [82].

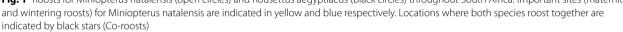
South Africa has a rich assemblage of karst caves and other underground openings, however, much of the current focus falls primarily on their archaeological and palaeontological significance [50, 89]. Currently, 22% of 458 ecosystem types in South Africa are classified as threatened [80] and whilst caves may fall within some of these zones, they have not yet been directly assessed as important ecosystems, nor incorporated into active management or conservation plans at a national level that we know of. At least 18% of South Africa's 60 reported bat species are either fully or partially dependent on caves [46, 61]. Of the cave-dependent species, the Natal-long fingered bat Miniopterus natalensis and the Egyptian Rousette bat *Rousettus aegyptiacus* are likely the most numerous and widespread [61]. Both M. natalensis and *R. aegyptiacus* distributions appear to be influenced more by the presence of suitable cave roosting sites than broader habitat or climatic associations ([8]; Schoeman et al., 2013). Karst areas (caves/limestone) presented a strong predictive variable in modelled bat species distributions in southern Africa at both a broad [16] and regional [58] scale, highlighting the importance of these landscape features for obligate cave-dwelling species like M. natalensis and R. aegyptiacus [61]. Currently, out of the known and reported 93 cave localities with bats, there are only 15 caves with verifiable records of resident bats (and 9 confirmed M. natalensis roosts) which are currently located within protected areas [67]. The remainder of caves is located outside formally protected areas and vulnerable to land-cover changes and other human impacts and disturbances.

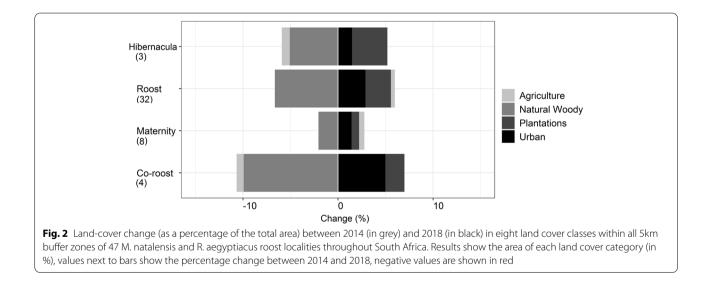
Both M. natalensis and R. aegyptiacus are species of interest as transmission hosts for potential zoonotic viruses [51], specifically, various potentially zoonotic coronaviruses [30, 31]. The two bat species are characterised by large population sizes and may often be found co-roosting, which increases the chance of cross-species viral sharing and infection [20, 61]. The viral host status and the abundance of M. natalensis and R. aegyptiacus throughout South Africa raises concerns about an increased chance for contact with humans and livestock. Concurrently, the lack of formal protection for these bats and their obligate roost environment is worrisome for continued cave-dwelling bat survival. This necessitates an understanding of the type and degree of current anthropogenic pressures around known roost sites for these bat species; important both for conservation actions and timely ecological interventions for future zoonotic spillover prevention. Therefore, this study aimed to determine the extent of land-cover change around roosts for M. natalensis and R. aegyptiacus in South Africa. Specific focus was placed on: 1) determining the extent of landcover change around roosts with particular focus on the extent of change to intact natural woody vegetation and anthropogenic land-use categories such as agriculture and urbanisation, 2) highlight specific roost site types with the greatest proportions of land cover change and lastly, 3) assess the current ecosystem protection level and threat status of known roost localities.

Results

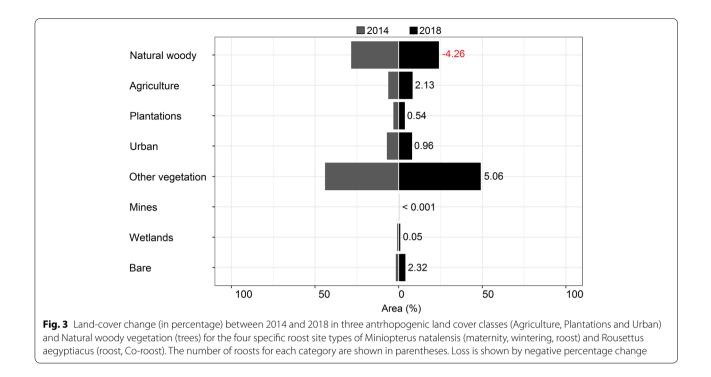
Within the 5 km buffer zones for all 47 reported roost localities, natural woody vegetation decreased by 4.26% from 2014 to 2018 (Fig. 1). For the anthropogenic land-cover categories, agriculture showed the







biggest overall percentage increase, followed by urban land cover and plantations. For the four specific roost types (hibernacula, roost, maternity and co-roosts), natural woody vegetation declined at all four site types but the biggest decline was observed at the co-roost sites (Fig. 2). Urban land-cover increased at all roost site types but also increased the most at the co-roost localities. From 2014 to 2018, the majority of natural woody vegetation loss (~34%) resulted from a conversion to the 'other vegetation' land cover category, whilst ~4% transitioned to urban and agricultural land cover types respectively (Fig. 3). In 2018, the average distance (\pm SE) for all roosts to the nearest urban settlements were 4.15 \pm 0.91 km. This was an average decrease of 0.17 km from 2014 (4.32 \pm 0.92 km), although this difference was not statistically significant (W=1137, *p*-value=0.91). The distance between urban settlements and roosts decreased at more than half of the roost sites (*n*=24), with settlements being closer to two roosts by 3 km and 5 km respectively. Hibernacula

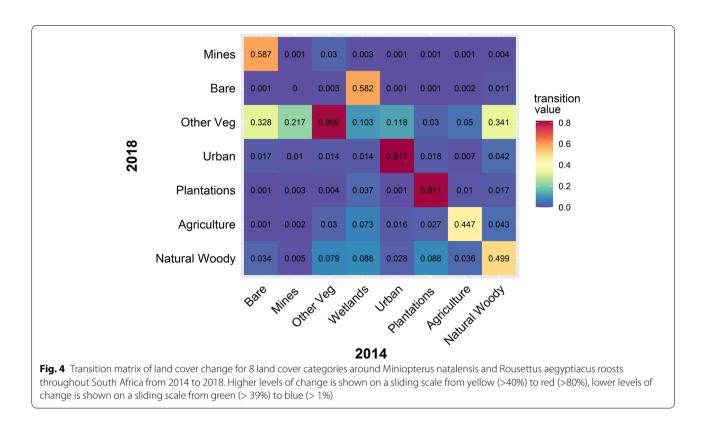


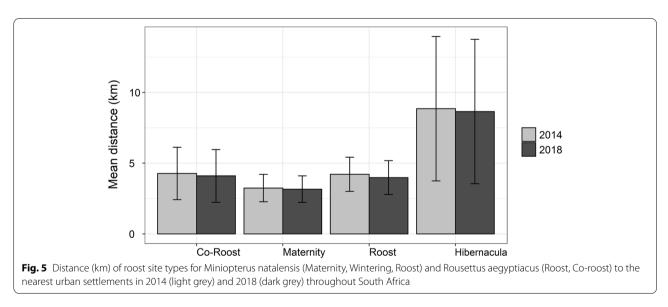
roosts were located the furthest from urban settlements (8.84 ± 1.27 km), whilst maternity roosts were located the closest (3.43 ± 0.42 km), with distances of all roosts to urban settlements showing a decreasing, although also not statistically significant, trend from 2014 to 2018 (Fig. 4). Seventy-two percent (72%) of all the roost types (n = 34) fell within ecosystems that were not protected, poorly protected or moderately protected according to the SANBI 2018 ecosystem protect level assessment, with only 13 roost sites (27%) located within well-protected ecosystems included seven roost sites, four maternity sites and two co-roosts.

Discussion

Land cover around bat-inhabited caves in South Africa has changed and is continuing to change. Within 5km of known *M. natalensis* and *R. aegyptiacus* cave roosts throughout the country, agriculture, plantations and urban settlements have increased. Simultaneously, natural woody vegetation has declined around all roosts from 2014 to 2018. The majority of change detected for this land-cover type was a conversion to the 'other vegetation' category (e.g., to shrubby vegetation or grasses), with conversion to urban and agricultural land-cover being second highest. Trees are a vital component of rural livelihoods throughout South Africa and are harvested for fuelwood and medicine (e.g., medicinal bark) [77, 90]. Current wood harvesting rates in South Africa are unsustainable, with the majority of trees lost within 1.5 km of human settlements [92]. This shifts the vegetation clutter characteristics and dominant vegetation types to shrubby vegetation (< 2 m canopy height) [7, 56], supporting our observations that 34% of natural woody cover around bat roosts shifted to the 'other vegetation' category. Trees and tree lines are important to various bat species for foraging and for commuting between sites [25, 45, 55]. The loss of trees also leads to habitat fragmentation, a reduction of bat foraging activity and changes the species composition [24]. Woody vegetation edges are important for clutter-edge foragers, like *M. natalensis* [36] and are likely important linear elements along their migratory routes [67].

Natural woody vegetation loss, and the subsequent loss of food resources (insects [27] and flowers and fruits [12], makes agricultural areas attractive alternatives to insectivorous bats, including *M. natalensis* [86, 91] and frugivorous bats [14]. In particular, *R. aegyptiacus* are attracted to agricultural areas due to the increased availability of fruit crops [13]. The prevalence and extent of crop-feeding by *R. aegyptiacus* bats in South Africa is yet to be assessed [5]. However, the increase in the agricultural land-cover class around cave roost sites from 2014 necessitates future investigation. This is especially important in terms of potential bat-human contact in orchards [23, 53], as well as the damaging long-term impacts on bat health and survival due to pesticide exposure [1, 11, 18, 19].





Urban land cover increased at all four roost site types, with the most change observed at *M. natalensis* and *R. aegyptiacus* co-roost sites. Similarly, expanding urban settlements are getting increasingly closer to more than half of the bat-inhabited caves in South Africa. Urbanisation is one of the greatest threats facing bat populations worldwide [28, 43]. Urban expansion is predicted to

cover 1.2 million km² by 2030, with the greatest expansion predicted to occur in biodiverse tropical areas, including Africa [76]. Notably, human populations in major cities in South Africa are projected to increase by as much as 23% by 2030 [62]. Urbanisation generally impacts bat populations negatively through habitat loss, artificial lights (through insect prey loss and commuting

disruption) and vehicle collisions on major roads [10, 49, 72]. Both M. natalensis and R. aegyptiacus appear to be adaptable foragers in urban settings [8, 79], yet little evidence is available as to how these species respond to areas that have recently undergone land-use transformation. However, their obligate cave-dwelling natures [61] indicates that their cave roosts sites are critical to their continued survival [16, 58]. Safeguarding co-roosts and maternity roosts may be especially crucial, where reproductive pressures are energetically costly for M. natalensis [68], weaken the immune systems of R. aegyptiacus during pup weaning periods (Geldenhuys et al., in prep) and where co-roosting may facilitate inter-species infection [20, 51]. At these sites, bat health and survival may be generally compromised and could be exacerbated by human interference.

The majority of cave roosts in this study did not fall within "well-protected" ecosystems [83]. The current lack of regulatory protection for cavernicolous bats and their roosts [59] is leaving South African caves increasingly vulnerable to disturbance and vandalism [34] and these behaviours will increase as more humans live in closer proximity to caves. To enter caves, CPF6 permits from the South African Department of Agriculture And Rural Development are required under the Nature Conservation Ordinance 12 of 1983, Section 9. Vandals are subject to a fine not exceeding ZAR1,500 (approximately \$100) or to imprisonment for a period not exceeding 18 months . However, little evidence exists about the enforcement of this rule. Whilst some caves may be considered culturally important under the South African National Heritage Resources Act [No. 25 of 1999], the majority of caves are not reported to be culturally significant and are therefore not included under this act [71]. Increased uncontrolled visitation, graffiti, trampling and cave destruction has led to a visible reduction in the size of R. aegyptiacus colonies at a cave roost in the Western Cape Province, with many dead bats observed by researchers throughout the cave [26], even though this cave is located in a protected area. Roosts within protected areas do not automatically guarantee effective conservation protection (as seen with other habitats, see [63]) and cave-specific conservation and protection actions are essential. There is also a need to determine the extent of roost disturbance and destruction for the roost sites mentioned in this study. Though the preservation of natural woody vegetation and forested habitat is also important, the protection of karsts as point resources for cavernicolous bats is essential to the bats' survival [85] and other cave associated biota.

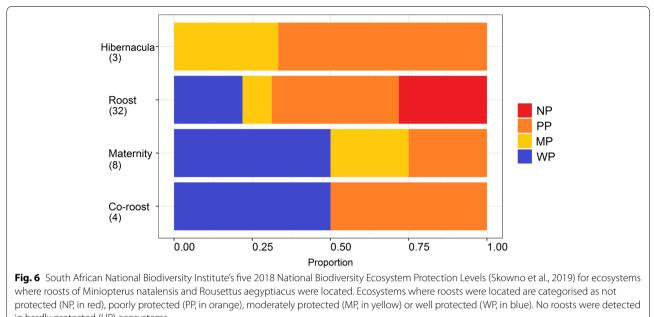
Anthropogenic activities that cause losses in wildlife habitat quantity and quality increase the opportunities for animal-human interactions and facilitate zoonotic disease transmission [38]. The destruction, disturbance and damage of roosts are some of the main factors affecting bat population decline worldwide [29]. Natural habitat loss, along with human intrusion at roost sites, will likely lead to more frequent human-bat encounters if no steps are taken to formally safeguard cave roost sites in South Africa. This is especially crucial as the worldwide encroachment of growing human populations into wildlife habitats, along with an increase in agriculture and livestock density in areas adjacent to fragmented forests, increases the risk of zoonotic virus transmission from bats to humans [73]. Bats, along with domesticated species, primates and rodents, are a large and diverse order that host a variety of viruses with zoonotic potential [38, 57], with several bat species (including M. natalensis and R. aegyptiacus) in South Africa earmarked for ongoing monitoring for potentially zoonotic viruses [30, 31, 51]. Our research has highlighted important roost localities for M. natalensis and R. aegyptiacus that are under pressure from land-cover changes, particularly increasing urbanisation and agricultural activities and the loss of trees. These cave roosts need to be prioritised for future research efforts and conservation actions, particularly given the proximity of some of these sites to human settlements.

Conclusions

Our study of land cover change around bat-inhabited caves throughout South Africa showed that human impacts are increasing around important bat roost sites; trees have decreased, whilst agriculture and urban settlements have increased. Distances have decreased between settlements and bat roosts. Because many roosts are not located in well-protected ecosystems and no formal cave-conservation plans currently exist, important bat roost sites are at risk of human interference and destruction and the likelihood of bat-human contact throughout South Africa is increasing. These developments are concerning for both human health and continued bat survival and cave-specific conservation is urgently required.

Methods

We used the cave roost dataset compiled by Pretorius et al. [67], which include 37M. *natalensis*-specific roosts localities. We expanded this dataset to include 10 *R. aegyptiacus* roost locations and also searched for literature/information mentioning *M. natalensis* and *R. aegyptiacus* in the same roosts (hereafter co-roosts). Roosts were classified as hibernacula roosts (confirmed *M. natalensis* presence April–July, n=3) and maternity (confirmed *M. natalensis* presence October–January, n=10) or simply as 'roost' if the importance of the site could not be confirmed [67]. *Rousettus aegyptiacus* roost importance could not be confirmed from literature



in hardly protected (HP) ecosystems

(except for co-roosts, n=4), therefore locality categories were pooled with the *M. natalensis* roost category (n=32). The dataset used in our analyses comprised 47 confirmed *M. natalensis* and *R. aegyptiacus* roost localities across South Africa (Fig. 6.). See the supplementary material (Table S1) for details about roosts and their related citations. Roost localities were mapped using ArcMap (ArcGIS for Desktop Version 10.5, ESRI Development Team). The home range size of *M. natalensis* and *R. aegyptiacus* are still currently unknown, therefore a 5km buffer zone was created around each roost and encompasses an average home range for at least two African bat species (see [60, 64]).

South African land-cover datasets for 2014 and 2018 were downloaded from the South African Department of Environmental Affairs (DEA) Environment Geographic Information Systems (EGIS) website (https://egis.envir onment.gov.za/data_egis/data_download/current). These maps have been created specifically to aid scientific research, environmental planning and protection, economic development, compliance monitoring, enforcement and strategic decision making by providing open access, standardised and comparable reference maps from which landscape changes can be determined and quantified [88]. The 2014 dataset is generated from Landsat 8 imagery acquired from dates spanning 2013–2014 based on 30-m raster cells. The 2018 map represents an updated land cover map currently available for South Africa and is compiled of multi-seasonal 20-m resolution Sentinel 2 satellite imagery [88]. Similar land-cover categories were concatenated to create eight land cover classes for both 2014 and 2018 (see Table 1). These eight land-cover classes for both dates were then exported from each 5km buffer zone for each cave to Microsoft Excel.

Using post-classification methods such as those used by Hardin et al. [33], we calculated the overall area of land-cover/ total area detected within the 5km buffer zones of all roosts based on the 'count' column of both the 2014 and 2018 datasets. To account for the differences in remote sensing technologies (i.e. different number of total sensed pixels) between the two time periods, we compared the differences between percentages of land cover change instead of the area of land-cover change. We also specifically investigated the percentage land cover change around the four different roost types (hibernacula, roost, maternity and co-roost) for the top three anthropogenic land cover types (agriculture, plantations and urban land cover) as well as natural woody vegetation. A land-use transition matrix was created using the overlay functions in ArcGIS system toolbox (see Zhang et al. [96] to represent changes for the land-cover classes around the roosts from 2014 to 2018.

The matrix gives a quantitative description of the current system state and state transition, providing detailed "from-to" change class information [87, 96]. The distances between roosts and the nearest urban settlements between 2014 and 2018 were tested for normality and because the data were not parametrically distributed, we statistically compared the distances using a two-sample Wilcoxon rank-sum test. Lastly, as an additional measure of threat levels to roost sites, we

Class	Definition	Rationale
1. Natural woody vegetation	Natural land cover category. 75% or more canopy cover, and canopy heights rang- ing between 2.5-6 m or more.	Woody vegetation favours bat flight [25, 45, 55], <i>M. natalensis</i> classified as a clutter- edge forager [36]
2. Agriculture	Anthropogenic land cover category. Includes commercial and subsistence agricul- ture and orchards. Active or recently active cultivated lands used for the produc- tion of food crops.	Fruit bats are attracted to orchards due to food abundance [14]. Insectivorous species consume pest insect species found in orchards [86, 91]. Often high levels of pesticide use in commercial agriculture sites [41]
3. Plantations	Anthropogenic land cover category. Dense to contiguous cover, planted tree forests, consisting primarily of exotic timber species, with canopy cover exceed- ing 35%, and canopy heights exceeding 2.5 m. Typically represented by mature commercial plantation tree stands. This class also includes smaller woodlots and windbreaks, where they have been identified by the same spectral-based image modelling procedures used to detect the plantation forests. Includes Open & Sparse Planted Forest and temporary unplanted/clear-felled plantation land cover classes	Single-species plantations may have limited resource value for bats due to lower insect biomass and diversity [3, 65, 94]
4. Urban	Anthropogenic land cover category. Built-up areas containing formally planned and constructed residential structures and associated utilities. The surface is pre- dominantly non-vegetated. This class therefore has the closest spatial representa- tion to all formal residential structures and associated hard-surface footprints. Also included in this category is all other urban structures (recreational fields), informal residential dwellings and villages	Street lights disturb commuting bats [84, 95]. Foraging bat density is lower in urban areas [48]
5. Other vegetation	Natural land cover category. All other vegetation classes with heights below 2.5 m. Includes grassland, low shrubland and sparsely wooded grassland.	
6. Mines	Anthropogenic land cover category. Built-up structures and areas associated with the administration and/or industrial processing and active extraction of mined resources	
7. Wetlands	Natural land cover category. Natural or semi-natural wetlands covered in permanent or seasonal herbaceous vegetation	
8. Bare	Permanent or semi-permanent, natural and anthropogenic non-vegetated sur- faces and landfill sites	

Table 1 Eight national land-cover classes and definitions and rationale for inclusion in this study. Only the first four land cover classes were focused on during this study, the

compared roost localities with the [83] National Biodiversity Assessment and Ecosystem Threat Status (NBA-ETS) map (obtained from Biodiversity Geographic Information System website (http://bgis.sanbi.org/Spati alDataset/Detail/2675). Ecosystem types in this dataset are classified according to protection level; not protected (NP), poorly protected (PP), hardly protected (HP), moderately protected (MP) and well protected (WP) [80]. These classifications are based on the proportion of each ecosystem type that remains in a good ecological condition relative to a series of thresholds, using the South African vegetation map, national forest types or high irreplaceability forest patches [80].

Statistical analyses and graphing (using the package *ggplot2* [93]) were performed in R (R Core Team 2017) in RStudio Desktop Software Version 1.1.463.

Supplementary Information

The online version contains supplementary material available at https://doi. org/10.1186/s40850-021-00095-5.

Additional file 1: Table S1. Names and aliases (in parentheses) of *Miniopterus natalensis* and *Rousettus aegyptiacus* roosts acquired from a meta-analysis of websites and scientific literature. The table also shows the roost importance, province where caves occur, the coordinates of the site (Lat, Lon) and the website and associated scientific references. Roost (R) shows *R. aegyptiacus* roost sites, whereas maternity and hibernacula relates to *M. natalensis* only.

Acknowledgements

We thank the anonymous reviewers and executive editor for their positive and helpful comments in improving this manuscript.

Authors' contributions

MP and MK conceptualised the project. MP collected the data and wrote the manuscript. WM provided insight into the virological aspect of the study and provided financial support. All authors read, edited and approved the final manuscript.

Funding

This work was financially supported in part by the National Research Foundation (NRF) of South Africa: the DSI-NRF South African Research Chair held by WM grant no. 98339. The financial assistance of the National Research Foundation (NRF) towards this research is hereby acknowledged. Opinions expressed and conclusions arrived at, are those of the authors and are not necessarily to be attributed to the NRF. The project is also sponsored by the Department of the Defense, Defense Threat Reduction Agency (HDTRA1–20-1-0025). The content of the information does not necessarily reflect the position or the policy of the federal government, and no official endorsement should be inferred.

Availability of data and materials

The datasets supporting the conclusions of this article are available in the additional files (Table S1) and from the Figshare repository (https://doi.org/10. 6084/m9.figshare.14986668).

Declarations

Ethics approval and consent to participate Not Applicable.

Consent for publication

Not Applicable.

Competing interests

The authors declare no competing interests.

Author details

¹Centre for Viral Zoonoses, Department of Medical Virology, Faculty of Health Sciences, University of Pretoria, Pretoria, South Africa. ²Mammal Research Institute, Department of Zoology and Entomology, Faculty of Natural and Agricultural Sciences, University of Pretoria, Pretoria, South Africa.

Received: 19 July 2021 Accepted: 28 October 2021 Published online: 20 November 2021

References

- Aktar W, Sengupta D, Chowdhury A. Impact of pesticides use in agriculture: their benefits and hazards. Interdiscip Toxicol. 2009;2:1–12. https:// doi.org/10.2478/v10102-009-0001-7.
- Allen T, Murray KA, Zambrana-Torrelio C, Morse SS, Rondinini C, Di Marco M, et al. Global hotspots and correlates of emerging zoonotic diseases. Nat Commun. 2017;8:1–10. https://doi.org/10.1038/s41467-017-00923-8.
- Apoznański G, Kokurewicz T, Blesznowska J, Kwasiborska E, Marszalek T, Górska M. Use of coniferous plantations by bats in western Poland during summer. Balt For. 2020;26. https://doi.org/10.46490/BF232.
- Avila-Flores R, Fenton MB. Use of spatial features by foraging insectivorous bats in a large urban landscape. J Mammal. 2005;86:1193–204. https://doi.org/10.1644/04-MAMM-A-085R1.1.
- Aziz SA, Olival KJ, Bumrungsri S, Richards GC, Racey PA. The conflict between pteropodid bats and fruit growers: species, legislation and mitigation. In: Bats in the Anthropocene: conservation of bats in a changing world: Springer; 2016. p. 377–426. https://doi.org/10.1007/978-3-319-25220-9_13.
- Bailey AM, Ober HK, Reichert BE, McCleery RA. Canopy cover shapes bat diversity across an urban and agricultural landscape mosaic. Environ Conserv. 2019;46:193–200. https://doi.org/10.1017/S0376892919000109.
- Banks D, Griffin N, Shackleton C, Shackleton S, Mavrandonis J. Wood supply and demand around two rural settlements in a semi-arid savanna, South Africa. Biomass Bioenergy. 1996;11:319–31. https://doi.org/10. 1016/0961-9534(96)00031-1.
- Barclay RMR, Jacobs DS. Differences in the foraging behaviour of male and female Egyptian fruit bats (*Rousettus aegyptiacus*). Can J Zool. 2011;89:466–73. https://doi.org/10.1139/z11-013.
- Barova S, Streit A. Action plan for the conservation of all bat species in the European Union 2018-2024. Brussels: European Commission, UNEP and Eurobats; 2018. Available on https://ec.europa.eu/environment/nature/ conservation/species/action_plans/pdf/EU%20Bats%20Action%20Plan. pdf
- Barré K, Kerbiriou C, Ing R-K, Bas Y, Azam C, Le Viol I, et al. Bats seek refuge in cluttered environment when exposed to white and red lights at night. Move Ecol. 2021;9:1–11. https://doi.org/10.1186/s40462-020-00238-2.
- Brinati A, Oliveira JM, Oliveira VS, Barros MS, Carvalho BM, Oliveira LS, et al. Low, chronic exposure to endosulfan induces bioaccumulation and decreased carcass total fatty acids in neotropical fruit bats. Bull Environ Contam Toxicol. 2016;97:626–31. https://doi.org/10.1007/ s00128-016-1910-8.
- 12. Cemansky R. Africa's indigenous fruit trees: a blessing in decline. Environ Health Perspect. 2015;123(12). https://doi.org/10.1289/ehp.123-A291.
- Centeno-Cuadros A, Hulva P, Romportl D, Santoro S, Stříbná T, Shohami D, et al. Habitat use, but not gene flow, is influenced by human activities in two ecotypes of Egyptian fruit bat (*Rousettus aegyptiacus*). Mole Ecol. 2017;26:6224–37. https://doi.org/10.1111/mec.14365.
- Chakravarthy A, Girish A. Crop protection and conservation of frugivorous bats in orchards of hill and coastal regions of Karnataka. Zoos Print J. 2003;18:1169–71. https://doi.org/10.11609/JoTT.ZPJ.18.8.1169-71.
- Coleman JL, Barclay RM. Prey availability and foraging activity of grassland bats in relation to urbanization. J Mammal. 2013;94:1111–22. https://doi. org/10.1644/12-MAMM-A-217.1.
- Cooper-Bohannon R, Rebelo H, Jones G, Cotterill F, Monadjem A, Schoeman MC, et al. Predicting bat distributions and diversity hotspots in southern Africa. Hystrix Italian J Mammal. 2016;27(1). https://doi.org/10. 4404/hystrix-27.1-11722.

- Daniel S, Korine C, Pinshow B. Central-place foraging in nursing, arthropod-gleaning bats. Can J Zool. 2008;86:623–6. https://doi.org/10. 1139/Z08-041.
- De Oliveira JM, de Almeida Lima GD, Destro ALF, Condessa S, Zuanon JAS, Freitas MB, et al. Short-term intake of deltamethrin-contaminated fruit, even at low concentrations, induces testicular damage in fruit-eating bats (*Artibeus lituratus*). Chemosphere. 2021;278:130423. https://doi.org/ 10.1016/j.chemosphere.2021.130423.
- Dennis GC, Gartrell BD. Nontarget mortality of New Zealand lesser shorttailed bats (*Mystacina tuberculata*) caused by diphacinone. J Wildl Dis. 2015;51:177–86. https://doi.org/10.7589/2013-07-160.
- Dietrich M, Kearney T, Seamark EC, Paweska JT, Markotter W. Synchronized shift of oral, faecal and urinary microbiotas in bats and natural infection dynamics during seasonal reproduction. R Soc Open Sci. 2018;5:180041. https://doi.org/10.1098/rsos.180041.
- Dietz C, Nill D, von Helversen O. Bats of Britain, Europe and Northwest Africa: Bloomsbury publishing; 2009. p. 440.
- Duchamp JE, Swihart RK. Shifts in bat community structure related to evolved traits and features of human-altered landscapes. Landsc Ecol. 2008;23:849–60. https://doi.org/10.1007/s10980-008-9241-8.
- Epstein JH, Anthony SJ, Islam A, Kilpatrick AM, Khan SA, Balkey MD, et al. Nipah virus dynamics in bats and implications for spillover to humans. Proc Natl Acad Sci. 2020;117:29190–201. https://doi.org/10.1073/pnas. 2000429117.
- Estrada-Villegas S, Meyer CFJ, Kalko EKV. Effects of tropical forest fragmentation on aerial insectivorous bats in a land-bridge island system. Biol Conserv. 2010;143:597–608. https://doi.org/10.1016/j.biocon.2009.11.009.
- Fenton MB, Cumming DH, Rautenbach I, Cumming GS, Cumming MS, Ford G, et al. Bats and the loss of tree canopy in African woodlands. Conserv Biol. 1998;12:399–407. https://doi.org/10.1046/j.1523-1739.1998. 96376.x.
- Ferreira RL, Giribet G, Du Preez G, Ventouras O, Janion C, Silva MS. The Wynberg cave system, the most important site for cave fauna in South Africa at risk. Subterranean Biol. 2020;36:73–81. https://doi.org/10.3897/ subtbiol.36.60162.
- Forister ML, Pelton EM, Black SH. Declines in insect abundance and diversity: we know enough to act now. Conserv Sci Pract. 2019;1:e80. https://doi.org/10.1111/csp2.80.
- Frick WF, Kingston T, Flanders J. A review of the major threats and challenges to global bat conservation. Ann N Y Acad Sci. 2019;1469:5–25. https://doi.org/10.1111/nyas.14045.
- Froidevaux J, Boughey K, Hawkins C, Jones G, Collins J. Evaluating survey methods for bat roost detection in ecological impact assessment. Anim Conserv. 2020;23:597–606. https://doi.org/10.1111/acv.12574.
- Geldenhuys, M., de Vries, L., Dietrich, M., Mortlock, M., Epstein, J. H., Weyer, J., Paweska, J.T., Markotter, W. 2021a. Longitudinal surveillance of diverse coronaviruses within a *Rousettus aegyptiacus* maternal colony towards understanding viral maintenance and excretion dynamics. In preparation.
- Geldenhuys M, Mortlock M, Epstein JH, Paweska JT, Weyer J, Markotter W. Overview of bat and wildlife coronavirus surveillance in Africa: a framework for global investigations. Viruses. 2021b;13:936. https://doi.org/10. 3390/v13050936.
- Grange ZL, Goldstein T, Johnson CK, Anthony S, Gilardi K, Daszak P, et al. Ranking the risk of animal-to-human spillover for newly discovered viruses. Proc Natl Acad Sci. 2021:118. https://doi.org/10.1073/pnas.20023 24118.
- Hardin PJ, Jackson MW, Otterstrom SM. Mapping, measuring, and modelling urban growth. In: Jensen RR, Gatrell JD, McLean D, editors. Geo-spatial technologies in urban environments. Berlin. 176 pp: Springer Science & Business Media; 2007. p. 141–76. https://doi.org/10.1007/ 978-3-540-69417-5_8.
- Helm CW, Cawthra HC, Cowling RM, De Vynck JC, Lockley MG, Marean CW, et al. Protecting and preserving South African aeolianite surfaces from graffiti. Koedoe. 2021;63:1–5. https://doi.org/10.4102/koedoe.v63i1. 1656.
- Hourigan CL, Catterall CP, Jones D, Rhodes M. The diversity of insectivorous bat assemblages among habitats within a subtropical urban landscape. Austral Ecol. 2010;35:849–57. https://doi.org/10.1111/j.1442-9993. 2009.02086.x.

- Jacobs DS. Intraspecific variation in wingspan and echolocation call flexibility might explain the use of different habitats by the insectivorous bat, *Miniopterus schreibersii* (Vespertilionidae: Miniopterinae). Acta Chiropterologica. 1999;1:93–103.
- Johnson CN, Balmford A, Brook BW, Buettel JC, Galetti M, Guangchun L, et al. Biodiversity losses and conservation responses in the Anthropocene. Science. 2017;356:270–5. https://doi.org/10.1126/science.aam9317.
- Johnson CK, Hitchens PL, Pandit PS, Rushmore J, Evans TS, Young CC, et al. Global shifts in mammalian population trends reveal key predictors of virus spillover risk. Proc R Soc B. 2020;287:20192736. https://doi.org/10. 1098/rspb.2019.2736.
- Jones KE, Purvis A, Gittleman JL. Biological correlates of extinction risk in bats. Am Nat. 2003;161:601–14. https://doi.org/10.1086/368289.
- Jones G, Jacobs DS, Kunz TH, Willig MR, Racey PA. Carpe noctem: the importance of bats as bioindicators. Endanger Species Res. 2009;8:93– 115. https://doi.org/10.3354/esr00182.
- Joshi NK, Leslie T, Rajotte EG, Biddinger DJ. Environmental impacts of reduced-risk and conventional pesticide programs differ in commercial apple orchards, but similarly influence pollinator community. Chemosphere. 2020;240:124926. https://doi.org/10.1016/j.chemosphere.2019. 124926.
- Jung K, Kalko EK. Adaptability and vulnerability of high flying Neotropical aerial insectivorous bats to urbanization. Divers Distrib. 2011;17:262–74. https://doi.org/10.1111/j.1472-4642.2010.00738.x.
- Jung K, Threlfall CG. Trait-dependent tolerance of bats to urbanization: a global meta-analysis. Proc R Soc B Biol Sci. 2018;285:20181222. https:// doi.org/10.1098/rspb.2018.1222.
- 44. Júnior DPL, Pereira D, Pires RAA, Dantas ESO, de Pereira RS, Bonci MM, et al. Spillover: the role of bats and relationships as reservoirs of zoonotic viruses and the origin of new coronaviruses. Forensic Res Criminol Int J. 2020;8:205–14. https://doi.org/10.15406/frcij.2020.08.00329.
- Kalda O, Kalda R, Liira J. Multi-scale ecology of insectivorous bats in agricultural landscapes. Agric Ecosyst Environ. 2015;199:105–13. https:// doi.org/10.1016/j.agee.2014.08.028.
- Kearney TC, Keith M, Seamark EC. New records of bat species using Gatkop cave in the maternal season. Mammalia. 2017;81:41–8. https:// doi.org/10.1515/mammalia-2015-0043.
- Lecina-Diaz J, Martínez-Vilalta J, Alvarez A, Banqué M, Birkmann J, Feldmeyer D, et al. Characterizing forest vulnerability and risk to climatechange hazards. Front Ecol Environ. 2021;19:126–33. https://doi.org/10. 1002/fee.2278.
- Lesiński G, Fuszara E, Kowalski M. Foraging areas and relative density of bats (Chiroptera) in differently human transformed landscapes. Z Säugetierkd. 2000;65:129–37.
- 49. Lesiński G. Linear landscape elements and bat casualties on roads-an example *Annales Zoologici Fennici*. 2008;45:277–81. https://doi.org/10. 5735/086.045.0406.
- 50. Mann A. South African fossil record. Int Encyclop Biol Anthropol. 2018:1–12. https://doi.org/10.1002/9781118584538.ieba0461.
- Markotter W, Coertse J, De Vries L, Geldenhuys M, Mortlock M. Bat-borne viruses in Africa: a critical review. J Zool. 2020;311:77–98. https://doi.org/ 10.1111/jzo.12769.
- 52. McCracken GF. Cave conservation: special problems of bats. Arizona: Course Booklet, Bat Conservation International, Portal; 2011. p. 212.
- McKee CD, Islam A, Luby SP, Salje H, Hudson PJ, Plowright RK, et al. The ecology of Nipah virus in Bangladesh: a Nexus of land-use change and opportunistic feeding behavior in bats. Viruses. 2021;13:169. https:// doi.org/10.3390/v13020169.
- Medellin RA, Wiederholt R, Lopez-Hoffman L. Conservation relevance of bat caves for biodiversity and ecosystem services. Biol Conserv. 2017;211:45–50. https://doi.org/10.1016/j.biocon.2017.01.012.
- Medina A, Harvey CA, Merlo DS, Vílchez S, Hernández B. Bat diversity and movement in an agricultural landscape in Matiguás, Nicaragua. Biotropica. 2007;39:120–8. https://doi.org/10.1111/j.1744-7429.2006. 00240.x.
- Mograbi PJ, Erasmus BF, Witkowski E, Asner GP, Wessels KJ, Mathieu R, et al. Biomass increases go under cover: woody vegetation dynamics in south African rangelands. PLoS One. 2015;10:e0127093. https://doi. org/10.1371/journal.pone.0127093.

- Mollentze N, Streicker DG. Viral zoonotic risk is homogenous among taxonomic orders of mammalian and avian reservoir hosts. Proc Natl Acad Sci. 2020, 117:9423–30. https://doi.org/10.1073/pnas.19191 76117.
- Monadjem A, Conenna I, Taylor PJ, Schoeman C. Species richness patterns and functional traits of the bat fauna of arid southern Africa. Hystrix Italian J Mammal. 2018;29:19–24. https://doi.org/10.4404/hystr ix-00016-2017.
- Monadjem A, Griffin M, Cotterill F, Jacobs D, Taylor PJ. Miniopterus natalensis. The IUCN red list of threatened species. E.T44862A22073129. 2017 . https://dx.doi.org/10.2305/IUCN.UK.2017-2.RLTS.T44862A22073129.en. Accessed 14 Mar 2021.
- Monadjem A, Reside A, Cornut J, Perrin MR. Roost selection and home range of an African insectivorous bat *Nycteris thebaica* (Chiroptera, Nycteridae). Mammalia. 2009;73:353–9.
- 61. Monadjem A, Taylor PJ, Schoeman MC, others. Bats of southern and Central Africa: a biogeographic and taxonomic synthesis: Wits University Press; 2020. https://doi.org/10.18772/22020085829.
- 62. National Planning Commission. South African National Development Plan 2030: Our future-make it work. Pretoria: Presidency of South Africa; 2012. p. 1–489. Available from: https://www.gov.za/issues/national-devel opment-plan-2030. Accessed 13 Aug 2019
- 63. Morrison ML. A proposed research emphasis to overcome the limits of wildlife-habitat relationship studies. J Wildl Manag. 2001;65:613–23. https://doi.org/10.2307/3803012.
- Noer LC, Dabelsteen T, Bohmann K, Monadjem A. Molossid bats in an African agro-ecosystem select sugarcane fields as foraging habitat. Afr Zool. 2012;47:1–11. https://doi.org/10.1080/15627020.2012.11407517.
- Phommexay P, Satasook C, Bates P, Pearch M, Bumrungsri S. The impact of rubber plantations on the diversity and activity of understorey insectivorous bats in southern Thailand. Biodivers Conserv. 2011;20:1441–56. https://doi.org/10.1007/s10531-011-0036-x.
- Plowright RK, Parrish CR, McCallum H, Hudson PJ, Ko AI, Graham AL, et al. Pathways to zoonotic spillover. Nat Rev Microbiol. 2017;15:502–10. https://doi.org/10.1038/nrmicro.2017.45.
- Pretorius M, Broders H, Keith M. Threat analysis of modelled potential migratory routes for *Miniopterus natalensis* in South Africa. Austral Ecology. 2020;45:1110–22. https://doi.org/10.1111/aec.12940.
- Pretorius M, Kearney T, Keith M, Markotter W, Seamark E, Broders H. Increased body mass supports energy compensation hypothesis in the breeding female Natal long-fingered bat *Miniopterus natalensis*. Acta Chiropterologica. 2019;20:319–28. https://doi.org/10.3161/15081109AC C2018.20.2.004.
- Racey PA, Entwistle AC. Conservation ecology. In: Kunz TH, Fenton MB, editors. Bat ecology. Chicago: University of Chicago Press; 2003. p. 680–743.
- Rainho A, Palmeirim JM. The importance of distance to resources in the spatial modelling of bat foraging habitat. PLoS One. 2011;6:e19227. https://doi.org/10.1371/journal.pone.0019227.
- Republic of South Africa Government Gazette. National Heritage Resources Act [No. 25 of 1999], vol. 406; 1999. Available from: http:// www.dac.gov.za/sites/default/files/Legislations%20Files/a25-99.pdf
- Rodriguez-Aguilar G, Orozco-Lugo CL, Vleut I, Vazquez L-B. Influence of urbanization on the occurrence and activity of aerial insectivorous bats. Urban Ecosyst. 2017;20:477–88. https://doi.org/10.1007/ s11252-016-0608-3.
- Rulli MC, D'Odorico P, Galli N, Hayman D. Land use change and coronavirus emergence risk. medRxiv. 2020;20166090. https://doi.org/10.1101/ 2020.07.31.20166090.
- Safi K, Kerth G. A comparative analysis of specialization and extinction risk in temperate-zone bats. Conserv Biol. 2004;18:1293–303. https://doi.org/ 10.1111/j.1523-1739.2004.00155.x.
- Saghir J, Santoro J. Urbanization in sub-Saharan Africa. Washington, DC: Center for Strategic & International Studies Report; 2018. p. 7. Available from: https://csis-prod.s3.amazonaws.com/s3fs-public/publication/ 180411_Saghir_UrbanizationAfrica_Web.pdf?o02HMOfqh99KtXG6ObTa clKKmRvk0Owd

- Seto KC, Güneralp B, Hutyra LR. Global forecasts of urban expansion to 2030 and direct impacts on biodiversity and carbon pools. Proc Natl Acad Sci. 2012;109:16083–8. https://doi.org/10.1073/pnas.1211658109.
- Shackleton CM, Shackleton SE, Buiten E, Bird N. The importance of dry woodlands and forests in rural livelihoods and poverty alleviation in South Africa. Forest Policy Econ. 2007;9:558–77. https://doi.org/10.1016/j. forpol.2006.03.004.
- Schoeman MC, Cotterill FPD, Taylor PJ, Monadjem A. Using potential distributions to explore environmental correlates of bat species richness in southern Africa: effects of model selection and taxonomy. Curr Zool. 2013;59(3).
- Schoeman MC. Light pollution at stadiums favors urban exploiter bats. Anim Conserv. 2016;19:120–30. https://doi.org/10.1111/acv.12220.
- Skowno AL, Poole CJ, Raimondo DC, Sink KJ, Van Deventer H, Van Niekerk L, et al. The National Biodiversity Assessment 2018: the status of South Africa's ecosystems and biodiversity. Synthesis report. South African National Biodiversity Institute, an entity of the Department of Environment. Pretoria: Forestry and Fisheries; 2019. p. 1–214. Available from: http://hdl.handle.net/20.500.12143/6362
- 81. Slay ME. Protecting caves. In: Encyclopedia of caves. 835: Elsevier; 2019. p. 830. https://doi.org/10.1016/B978-0-12-814124-3.00100-X.
- Sokolow SH, Nova N, Pepin KM, Peel AJ, Pulliam JR, Manlove K, et al. Ecological interventions to prevent and manage zoonotic pathogen spillover. Philos Trans R Soc B. 2019;374:20180342. https://doi.org/10. 1098/rstb.2018.0342.
- South African National Biodiversity Institute. 2018 Terrestrial ecosystem threat status and protection level layer [Vector] 2018. Downloaded on 08 May 2021. Available from: http://bgis.sanbi.org/SpatialDataset/Detail/ 2675
- Stone EL, Jones G, Harris S. Street lighting disturbs commuting bats. Curr Biol. 2009;19:1123–7. https://doi.org/10.1016/j.cub.2009.05.058.
- Struebig MJ, Kingston T, Zubaid A, Le Comber SC, Mohd-Adnan A, Turner A, et al. Conservation importance of limestone karst outcrops for Palaeotropical bats in a fragmented landscape. Biol Conserv. 2009;142:2089–96. https://doi.org/10.1016/j.biocon.2009.04.005.
- Taylor PJ, Matamba E, Steyn JNK, Nangammbi T, Zepeda-Mendoza ML, Bohmann K. Diet determined by next generation sequencing reveals pest consumption and opportunistic foraging by bats in macadamia orchards in South Africa. Acta Chiropterol. 2017;19:239–54. https://doi. org/10.3161/15081109ACC2017.19.2.003.
- Teferi E, Bewket W, Uhlenbrook S, Wenninger J. Understanding recent land use and land cover dynamics in the source region of the upper Blue Nile, Ethiopia: spatially explicit statistical modeling of systematic transitions. Agric Ecosyst Environ. 2013;165:98–117. https://doi.org/10.1016/j. agee.2012.11.007.
- Thompson M. South African National Land-Cover 2018 report and accuracy assessment: Geoterralmage SA Pty Ltd; 2019. Availablle from: https://egis.environment.gov.za/data_egis/data_download/current
- Van Der Merwe NJ, Thackeray JF, Lee-Thorp JA, Luyt J. The carbon isotope ecology and diet of Australopithecus africanus at Sterkfontein, South Africa. J Hum Evol. 2003;44:581–97. https://doi.org/10.1016/S0047-2484(03)00050-2.
- Van Wyk A, Prinsloo G. Medicinal plant harvesting, sustainability and cultivation in South Africa. Biol Conserv. 2018;227:335–42. https://doi.org/ 10.1016/j.biocon.2018.09.018.
- Weier SM, Moodley Y, Fraser MF, Linden VM, Grass I, Tscharntke T, et al. Insect pest consumption by bats in macadamia orchards established by molecular diet analyses. Global Ecol Conserv. 2019;18:e00626. https://doi. org/10.1016/j.gecco.2019.e00626.
- Wessels KJ, Colgan M, Erasmus BFN, Asner G, Twine W, Mathieu R, et al. Unsustainable fuelwood extraction from south African savannas. Environ Res Lett. 2013;8:014007. https://doi.org/10.1088/1748-9326/8/1/014007.
- Wickham H. ggplot2: elegant graphics for data analysis. New York. Available from: http://ggplot2.org. Accessed 22 Oct 2020: Springer-Verlag; 2009. https://doi.org/10.1007/978-0-387-98141-3.
- 94. Wordley CF, Sankaran M, Mudappa D, Altringham JD. Bats in the Ghats: agricultural intensification reduces functional diversity and increases trait

filtering in a biodiversity hotspot in India. Biol Conserv. 2017;210:48–55. https://doi.org/10.1016/j.biocon.2017.03.026.

- Zeale MR, Stone EL, Zeale E, Browne WJ, Harris S, Jones G. Experimentally manipulating light spectra reveals the importance of dark corridors for commuting bats. Glob Chang Biol. 2018;24:5909–18. https://doi.org/10. 1111/gcb.14462.
- Zhang B, Zhang Q, Feng C, Feng Q, Zhang S. Understanding land use and land cover dynamics from 1976 to 2014 in Yellow River Delta. Land. 2017;6:20. https://doi.org/10.3390/land6010020.

Publisher's Note

Springer Nature remains neutral with regard to jurisdictional claims in published maps and institutional affiliations.

Ready to submit your research? Choose BMC and benefit from:

- fast, convenient online submission
- thorough peer review by experienced researchers in your field
- rapid publication on acceptance
- support for research data, including large and complex data types
- gold Open Access which fosters wider collaboration and increased citations
- maximum visibility for your research: over 100M website views per year

At BMC, research is always in progress.

Learn more biomedcentral.com/submissions

